

## **General Notes**

Do not scale from this drawing. Only work to written dimensions

This drawing is the property of Fletcher-Rae (UK) Limited (t/a Fletcher-Rae) and copyright is reserved by them. The drawing is not to be copied or disclosed by or to any unauthorised persons without the prior written consent of Fletcher-Rae (UK) Limited.

Highways & Access Key:





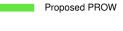




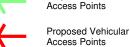
Initial Site Infrastructure



Existing PROW to be diverted/stopped up



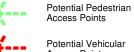




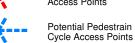
Proposed Pedestrian



Proposed Pedestrain Cycle Access Points



Access Points Potential Vehicular Access Points



Potential Pedestrain

P20 Blue arrow to main site access 28.09.23 LC RT P19 Proposed Pedestrian cycle access 11.04.23 MG RT point added to Zone E East

P18 Strategic landscaping and carparking layouts adjusted to allow for retention of existing tree & root protection zone

P17 Minor amends to PPs following 04.04.23 RT





March 2022

**Lancashire County Council and Maple Grove Developments** 

Lancashire Central, Cuerden

Parameters Plan 2 - Highways and Access

21017-FRA-XX-ZZ-DR-A-9112

Architects | Master Planners | Designers Hill Quays, 5 Jordan Street, Manchester, M15 4PY

- +44 (0) 161 242 1140 +44 (0) 161 242 1141 www.fletcher-rae.com info@fletcher-rae.com