# FIGURE 2.1 CUMULATIVE SCHEMES PLAN



## **LEGEND**



Site Boundary

#### **Scheme Name and Application Number**



Pickerings Farm Site Flag Lane Penwortham Lancashire PR1 9TP (Ref. 07/2018/8539/SCO)



Test Track Aston Way Moss Side Industrial Estate Leyland Lancashire PR26 7TZ (Ref. 07/2017/2375/SCO)



Penwortham Mills Factory Lane Penwortham Preston Lancashire PR1 9SN (Ref. 07/2020/00380/SCO)



Leyland Test Track (Ref. 07/2017/3361/ORM)



Land West of Lancashire Business Park (Ref. 07/2020/00781/OUT)



Former New Mill site Land off Wesley Street, Bamber Bridge (Ref. 07/2012/0728/OUT)

Land Formerly Gas Works, Leyland Road,



Land to the rear of 2 Leyland Lane 454 Croston Road (Ref. 07/2012/0627/ORM)



North of Altcar Lane (Ref. 07/2016/0591/OUT)



Land Near Shaw Road Brook Road, Alkcar Lane (Ref. 07/2016/0591/OUT)



Lydiate Quarry Lydiate Lane Leyland Preston Lancashire PR25 4UB (Ref. 07/2006/0672/CM)



Woodcocks Farm (Ref. 10/00414/OUTMAJ)



Land North of Lancaster Lane (Ref. 12/00941/OUTMAJ)



Land adjoining Cuerden residential Park (Ref. 12/00872/FULMAJ)

### Lancashire Central, Cuerden

Drawing Title


#### **Cumulative Schemes Plan**


Drawn by Check by 14.04.2022 1:30000@A3 Project No Drawing No 21616 LN-E-01





Town Planning • Master Planning & Urban Design • Architecture • Landscape Planning & Design • Infrastructure & Environmental Planning • Heritage • Graphic Communication • Communication & Engagement • Development Economics





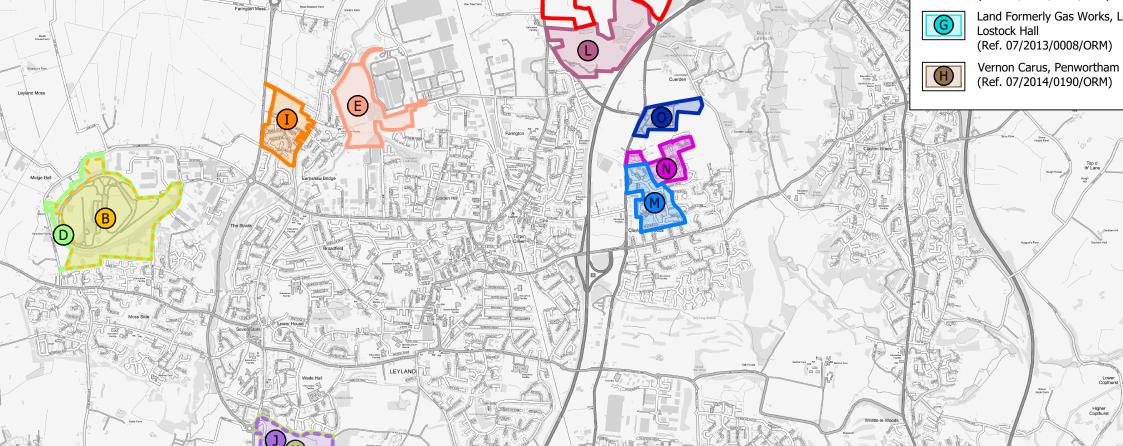


FIGURE 2.1